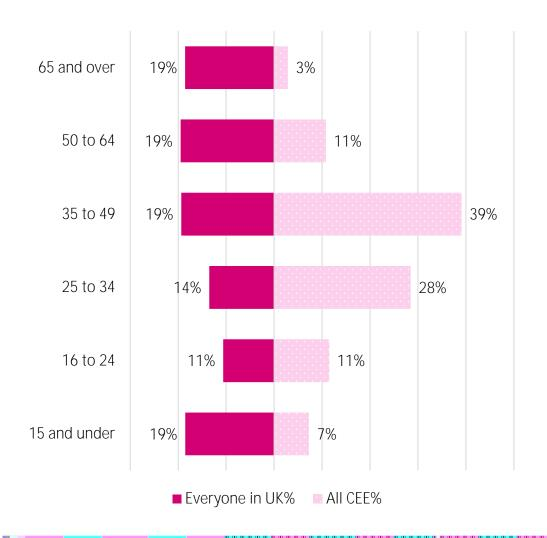



_			
	_		
-			














Limited visual data available via census map

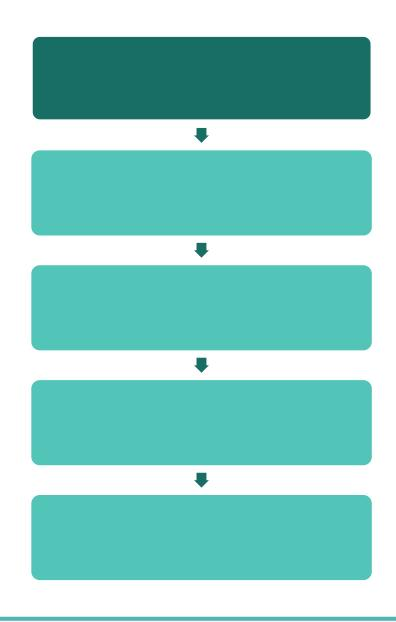
^{*}By observation, not population density, results may vary slightly when analysing ward population density by community group














1877 - Land





